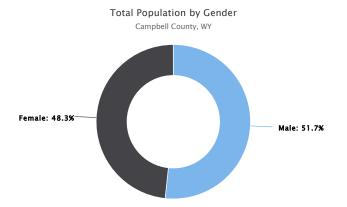
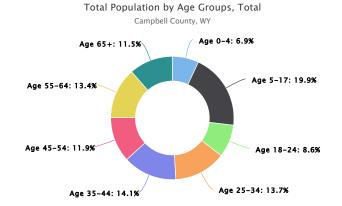
CAMPBELL COUNTY

Total Population

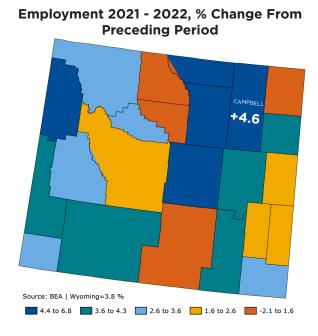
A total of 46,857 people live in the 4,802.07 square mile report area defined for this assessment according to the U.S. Census Bureau American Community Survey 2018-22 5-year estimates. The population density for this area, estimated at 10 persons per square mile, is less than the national average population density of 94 persons per square mile.

Report Area	Total Population	Total Land Area (Square Miles)	Population Density (Per Square Mile)
Campbell County, WY	46,857	4,802.07	10
Wyoming	577,929	97,088.76	6
United States	331,097,593	3,533,269.34	94





Excerpt from the 2024 Community Action Partnership Report. To view the full report, click HERE.



Top Needs Identified in CNA:

HEALTHCARE TRANSPORTATION INFLATION / COST OF GOODS & SERVICES



Living wage calculation from MIT

