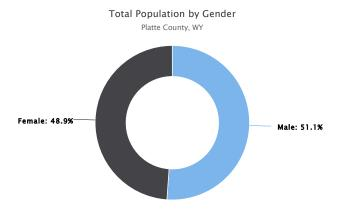
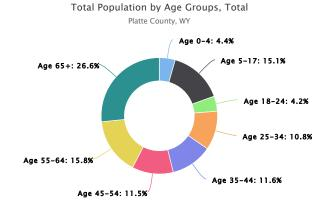
PLATTE COUNTY

Total Population

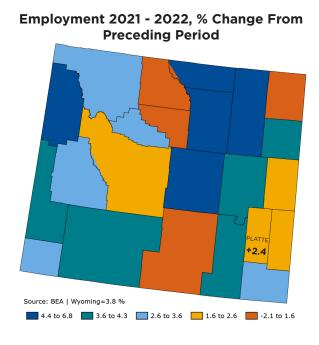
A total of 8,618 people live in the 2,081.46 square mile report area defined for this assessment according to the U.S. Census Bureau American Community Survey 2018-22 5-year estimates. The population density for this area, estimated at 4 persons per square mile, is less than the national average population density of 94 persons per square mile.

Report Area	Total Population	Total Land Area (Square Miles)	Population Density (Per Square Mile)
Platte County, WY	8,618	2,081.46	4
Wyoming	577,929	97,088.76	6
United States	331,097,593	3,533,269.34	94





Excerpt from the 2024 Community Action Partnership Report. To view the full report, click HERE.



Top Needs Identified in CNA:

INCOME AND ASSETS EMPLOYMENT HOUSING



Living wage calculation from MIT

