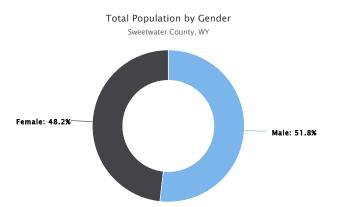
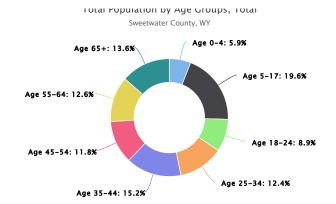
## SWEETWATER COUNTY

## **Total Population**

A total of 42,079 people live in the 10,426.98 square mile report area defined for this assessment according to the U.S. Census Bureau American Community Survey 2018-22 5-year estimates. The population density for this area, estimated at 4 persons per square mile, is less than the national average population density of 94 persons per square mile.

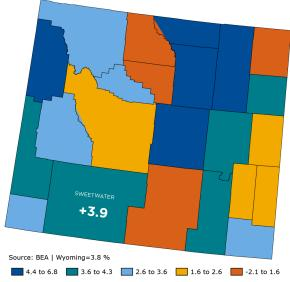
Report Area	Total Population	Total Land Area (Square Miles)	Population Density (Per Square Mile)
Sweetwater County, WY	42,079	10,426.98	4
Wyoming	577,929	97,088.76	6
United States	331,097,593	3,533,269.34	94





Excerpt from the 2024 Community Action Partnership Report. To view the full report, click HERE.





Top Needs Identified in CNA:

## **COST OF LIVING AND INFLATION EMPLOYMENT AND LOW WAGES** HOUSING



Living wage calculation from MIT

